










Legend

- ★ TPWD Artificial Reefs 
- ▲ Potential TPWD Reefs 
- TX Rigs: No Application 
- ⊙ TX Rigs: Pending Removal 
- ⊗ TX Rigs: Approved for Removal 
-  Texas Pipelines
-  Fairway
-  2NM Fairway Buffer
-  State/Federal Boundary
-  State/Federal OCS Blocks
-  New Potential Planning Zones

Red Dots are
Rigs removed
prior to 2010

Black Dots are
Rigs removed
after 2010

Artificial Reefs Buffer Nautical Miles

 5